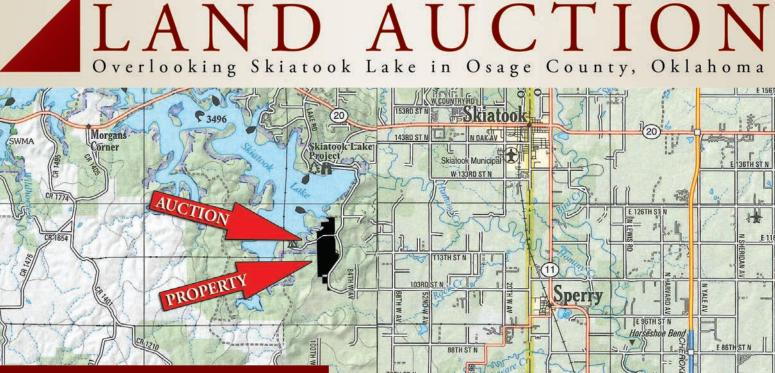




AUCTION SITE DIRECTIONS • Auction site sits adjacent to Tract 7, within the Tall Chief Cove Recreation Area.

DIRECTIONS TO PROPERTY From downtown Tulsa take a LL Tisdale Parkway north and exit on Apache Street, turn left and travel for approximately 9.5 miles as the street becomes N 52nd W Ave. At the intersection of W 103rd Street North, turn left and follow for 1.5 miles and property will begin on your left.



Overlooking Skiatook Lake in Osage County, Oklahoma **LAND AUCTION**

SEPTEMBER 27 6:30PM, TUESDAY,

held at The Springs Event Venue, Sperry, OK

from 10± to 61± acres from 10± to 61± acres

OVERLOOKING SKIACOOK LAKE IN OSAGE COUNTY, OKIAhoma

SEPTEMBER 27 6:30PM, TUESDAY,

held at The Springs Event Venue, Sperry, OK

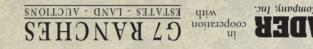
gyjivav Suippig 211110


E 86TH ST N

from 3± to IO2± acres offered in 17 tracts **E**ACTES

Elevated Lake Views, Mature Hardwoods, Open Meadows, Ponds and Creeks

Development, Home-Site and Recreational Potential Adjacent to Tall Chief Cove Recreation Area Surrounding Cross Timbers Marina and







SchraderAuction_com **800.451.2709**

ers no beoinwood 🔪 😒 🊹 Gdul IIOY

sollow Us and Download Out iOS App:

istered One Week in οπο είτα δάιτο συμικό απείδα της ONLINE BIDDING AVAILABLE

brent@schraderauction.com Brent Wellings • 972-768-5165 **AUCTION MANAGER:**

800.451.2709 • 260.244.7606 950 N Liberty Dr, Columbia City, IN 46725 Vacioneer Ac-292 kucioneer Lic. #158091

Surrounding Cross Timbers Marina and Adjacent to Tall Chief Cove Recreation Area

Elevated Lake Views, Mature Hardwoods, Open Meadows, Ponds and Creeks

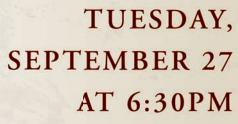
Development, Home-Site and Recreational Potential



G7 RANCHES ESTATES - LAND - AUCTIONS

LAND AUCTION Overlooking Skiatook Lake in Osage County, Oklahoma

acres offered in 17 tract from 3± to 102± acres



held at The Springs Event Venue, Sperry, OK online bidding available



LAND AUCTION Overlooking Skiatook Lake in Osage County, Oklahoma

 $\begin{array}{c} \pm \text{ acres} \\ \text{offered in 17 tracts} \\ from 3 \pm to 102 \pm acres \end{array}$ This ranch is a unique opportunity to acquire an attractive combination of land with development,

home-site and recreational potential surrounding Cross Timbers Marina and adjacent to Tall Chief Cove Recreation Area on Skiatook Lake. Featuring a blend of elevated lake view ridges, with elevations to 950 feet, mature hardwoods, open meadows, ponds and creeks this property has a diversity of terrain attractive to many different Buyers. We have parceled the property in a manner that allows Buyers to pursue individual parcels or a combination of tracts that best fit their needs!

- Tract One: 14± acres with approximately 1,200 feet of frontage along Marina Drive. This tract is adjacent to Cross Timbers Marina and has potential for development or an individual home-site.
- Tract Two: "Swing Tract" 40± acres with approximately 1,700 feet of frontage along Corps of Engineers/US Government land, which fronts Skiatook Lake. Tract Two has an elevated ridgeline which traverses diagonally through the tract and offers outstanding topography for future development or a private
- Tract Three: 11± acres on the corner of Lake Rd and Tall Chief Cover Rd, heavily wooded with great elevation.
- Tract Four: 11± acres with approximately 500 feet of frontage along Tall Chief Cove Rd, this parcel is heavily wooded and easily has navigable topography.
- Tract Five: 11± acres with approximately 500 feet of frontage along Tall Chief Cove Rd, this parcel consists of a nice ridgeline and wet weather creek running along the north side.
- Tract Six: 11± acres with over 500 feet of frontage along Tall Chief Cove Rd with a nice level topography along the road.
- Tract Seven: 10 + acres with Tall Chief Cove Rd frontage on two sides, this parcel is heavily woods and easily accessible from different locations.
- Tract Eight: 17± acres on the corner of Lake Rd and Tall Chief Cove Rd. This parcel is heavily wood, has great topography changes and features a clear, deep pond on the southern on of the tract.
- **Tract Nine:** 15± acres with over 500 feet of frontage along Tall Chief Cove Rd. This tract is level along the roadside of tapers toward the south into a deep creek bottom on the adjacent tract.
- Tract Ten: 15± acres with over 500 feet of frontage along Tall Chief Cove Rd. This parcel is very level on the northeastern corner and tapers to the south overlook a beautiful creek bottom.

- Tract Eleven: 102± acres with over 1,900 feet of contiguous fence line with the Tall Chief Cover Recreation Area. This parcel offers an outstanding opportunity for a unique recreational tract and has many suitable home-sites.
- Tract Twelve: 24± acres with over 1,000 feet of frontage along Lake Rd. This parcel features a combination of open meadow, a nice pond, mature hardwoods and level topography.
- Tract Thirteen: 50± acres with frontage along Lake Road and over 1,300 feet of the highest ridgeline on the entire ranch, reaching 950 feet. Terrific vistas of the lake, mature hardwoods, a small pond and some open pasture create an attractive combination of features on this parcel.
- Tract Fourteen: 61± acres with frontage along Lake Road and over 2,000 feet of the highest ridgeline on the entire ranch, reaching 950 feet. This parcel has some wonderful vistas of the surrounding landscape, including the lake of meadows to the south. These views combined with open pastureland and mature hardwoods make an exceptional recreational, home-site or development tract.
- Tract Fifteen: 30± acres with approximately 800 feet of frontage along Lake Road. This parcel has a combination of open pasture, mature hardwoods and a great ridge line running along the western side.
- Tract Sixteen: 15± acres with approximately 900 feet of frontage along Lake Road. This parcel is a combination open meadows, a small wet weather creek and mature hardwoods.
- **Tract Seventeen:** 3± acre rectangular parcel with approximately 700 feet of frontage along Lake Road and is mostly mature hardwood timber.

